Trajectory and atmospheric structrure reconstruction from entry probes: Demonstration of a real-time reconstruction technique using a simple direct-to-Earth radio link

Paul Withers (Boston University)
Abstract 30.11
Wednesday 2010.10.06 15:30-18:00
DPS meeting 2010, Pasadena CA

Manuscript in review at Planetary and Space Science

Why bother?

Engineering

- Immediate estimate of landing site location
- Identification of anomalous events during EDL
- Immediate assessment of accuracy of predicted atmospheric conditions

Outreach

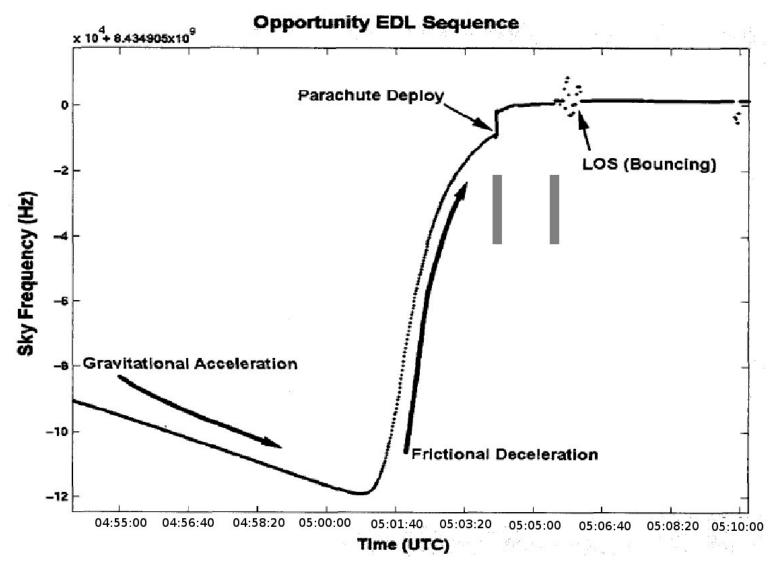
Instant data product available during period of greatest public attention

Insurance

Scientific results and engineering information in the event of mission failure

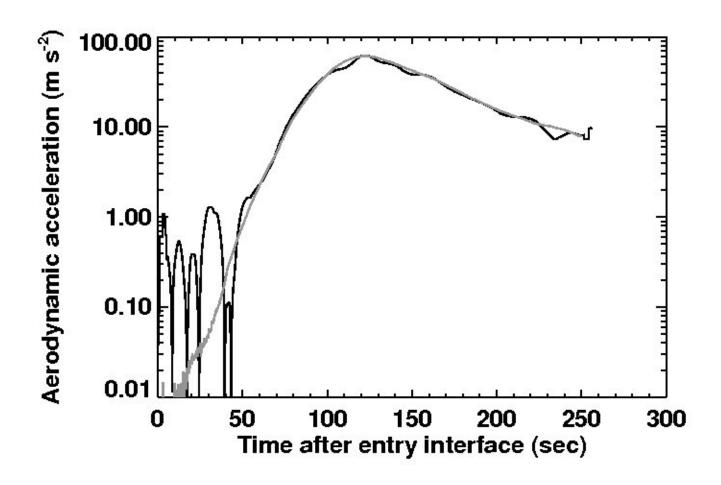
Demonstration on Opportunity

- Actual frequency data not yet located
- Digitized version of published figure used instead
 - This will greatly reduce the accuracy of the technique, but is sufficient for a concept demonstration
- Black lines on figures are derived using this technique
- Grey lines on figures are from a traditional reconstruction using accelerometer data

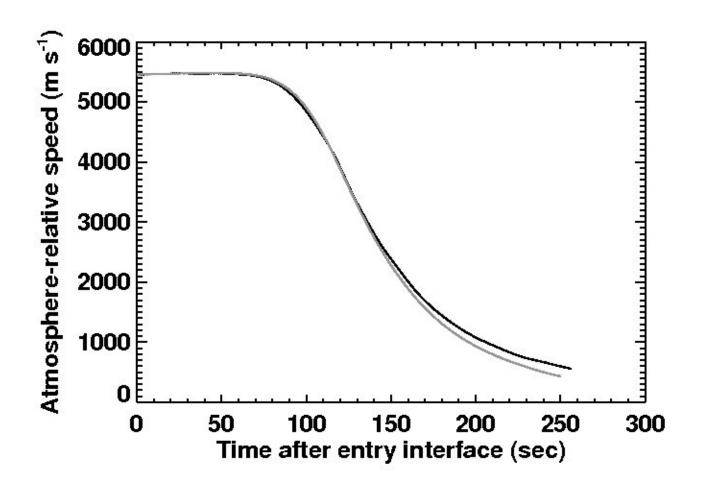


Modified from Figure 6 of Johnston et al. (2004)

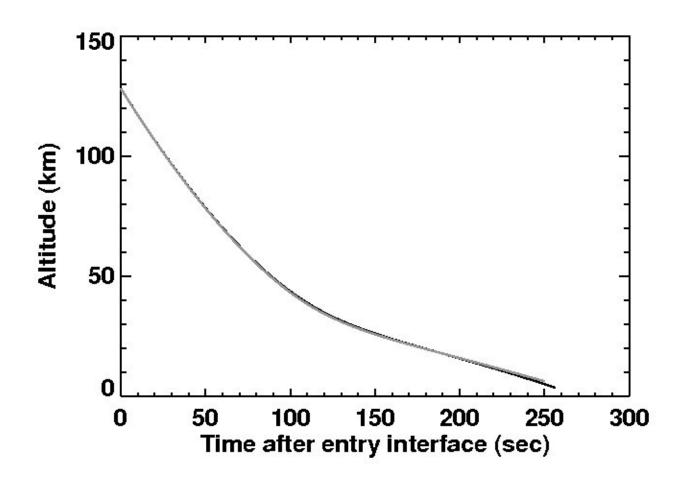
Aerodynamic acceleration



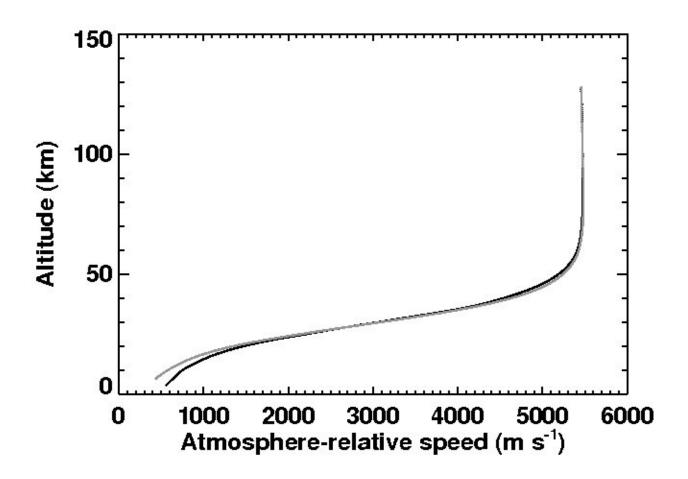
Reconstructed speed



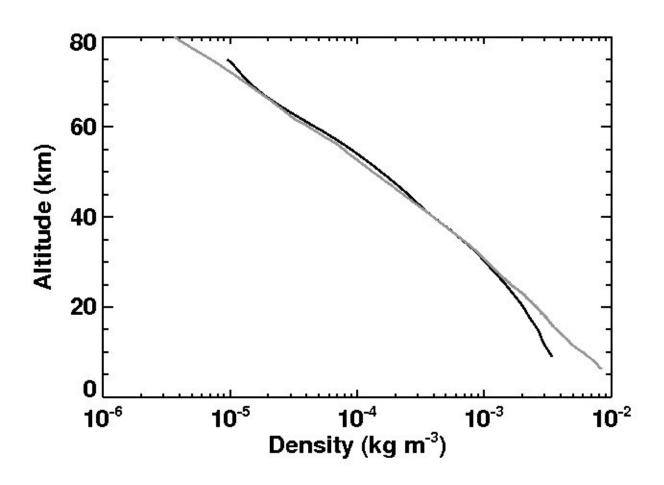
Reconstructed altitude



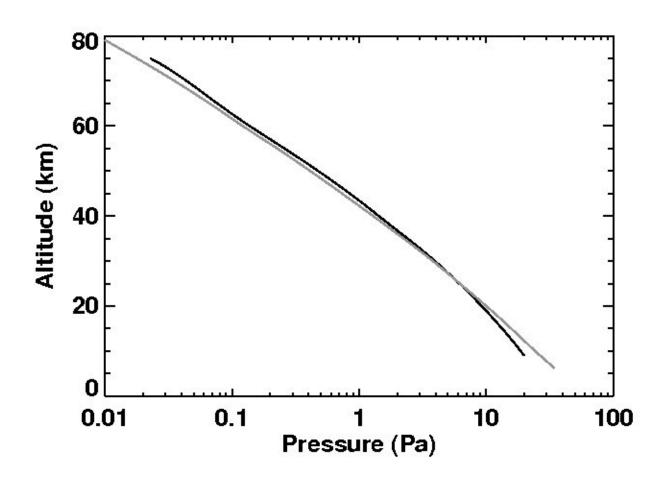
Reconstructed speed



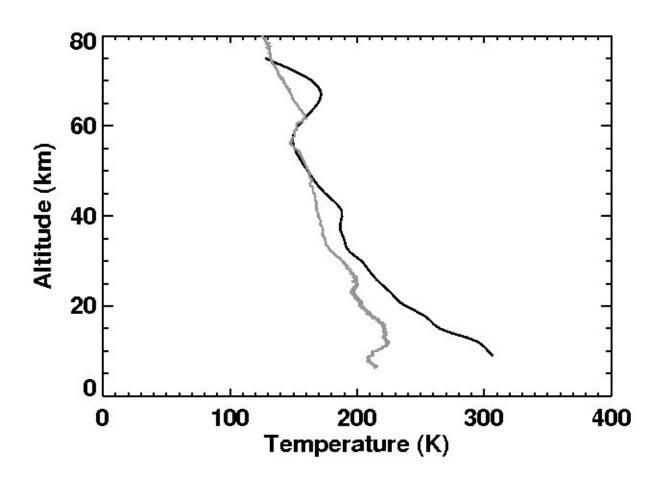
Reconstructed density



Reconstructed pressure



Reconstructed temperature



Discussion

- The technique works successfully
- Determination of its intrinsic accuracy requires a case study using actual data, not data extracted from a digitized figure

Potential application to MSL, ESA's 2016
 EDL demonstrator, other future missions